



REGIONAL SPECIALISED METEOROLOGICAL CENTRE-TROPICAL CYCLONES, NEW DELHI TROPICAL WEATHER OUTLOOK

DEMS-RSMC SPECIAL TROPICAL CYCLONES NEW DELHI DATED 03.03.2022

SPECIAL TROPICAL WEATHER OUTLOOK FOR NORTH INDIAN OCEAN (THE BAY OF BENGAL AND ARABIAN SEA) VALID FOR NEXT 120 HOURS ISSUED AT 0600 UTC OF 03.03.2022 BASED ON 0300 UTC OF 03.03.2022.

BAY OF BENGAL: DEPRESSION OVER SOUTHWEST BAY OF BENGAL AND ADJOINING EQUATORIAL INDIAN OCEAN

THE DEPRESSION OVER SOUTHWEST BAY OF BENGAL AND ADJOINING EQUATORIAL INDIAN OCEAN MOVED NORTHWESTWARDS AND LAY CENTERED AT 0300 HRS UTC OF TODAY, THE 3RD MARCH 2022, OVER THE SAME REGION NEAR LATITUDE 5.6°N AND LONGITUDE 83.7°E, ABOUT 420 KM SOUTH-SOUTHEAST OF TRINCOMALEE (43418), 760 KM SOUTH-SOUTHEAST OF NAGAPPATTINAM (43347) 820 KM SOUTH-SOUTHEAST OF PUDUCHERRY (43331) AND ABOUT 900 KM SOUTH-SOUTHEAST OF CHENNAI(43279).

IT IS LIKELY TO INTENSIFY FURTHER INTO A DEEP DEPRESSION DURING NEXT 24 HOURS. IT IS LIKELY TO MOVE NORTHWESTWARDS ALONG AND OFF EAST COAST OF SRI LANKA TOWARDS NORTH TAMIL NADU COAST DURING NEXT 48 HOURS.

FORECAST TRACK AND INTENSITY ARE GIVEN IN THE FOLLOWING TABLE:

DATE/TIME(UTC)		MAXIMUM SUSTAINED	CATEGORY OF CYCLONIC
	(LAT. ⁰N/	SURFACE	DISTURBANCE
	LONG. ⁰E)	WIND SPEED (KMPH)	
03.03.22/0300	5.6/83.7	40-50 GUSTING TO 60	DEPRESSION
03.03.22/1200	6.7/83.0	45-55 GUSTING TO 65	DEPRESSION
04.03.22/0000	8.1/82.2	50-60 GUSTING TO 70	DEEP DEPRESSION
04.03.22/1200	9.5/81.5	50-60 GUSTING TO 70	DEEP DEPRESSION
05.03.22/0000	10.9/80.7	50-60 GUSTING TO 70	DEEP DEPRESSION

THE INTENSITY OF THE SYSTEM IS T1.5. ASSOCIATED BROKEN LOW/MED CLOUDS WITH EMBEDDED INTENSE TO VERY INTENSE CONVECTION LAY OVER AREA BET LAT 5.0DEG N TO 12.0DEGN LONG 80.0 DEG E TO 91.0E & SRILANKA. MINIMUM CLOUD TOP TEMPERATURE IS MINUS 93 DEG C. CONVECTION IS MORE IN THE NORTHERN SECTOR OF THE SYSTEM.

THE ESTIMATED MAXIMUM SUSTAINED WIND SPEED IS 25 KNOTS GUSTING TO 35 KNOTS. THE SEA CONDITION IS ROUGH TO VERY ROUGH OVER SOUTHWEST BAY OF BENGAL & ADJOINING EQUATORIAL INDIAN OCEAN. THE ESTIMATED CENTRAL PRESSURE IS 1004 HPA.

REMARKS:

SEA SURFACE TEMPERATURE IS AROUND 28-29°C OVER SOUTHWEST AND WESTCENTRAL BOB. TROPICAL CYCLONE HEAT POTENTIAL IS AROUND 60-80 KJ/CM² OVER THE SAME REGION. THE MADDEN JULIAN INDEX (MJO) CURRENTLY LIES IN PHASE 6 WITH AMPLITUDE LESS THAN 1. IT IS LIKELY TO CONTINUE IN THE SAME PHASE FOR THE NEXT 2-3 DAYS WITH AMPLITUDE REMAINING LESS THAN 1. THE PHASE OF MJO IS NOT CONDUCIVE FOR ENHANCED CONVECTION DURING NEXT 2-3 DAYS.

LOW LEVEL VORTICITY IS AROUND 150 X10⁻⁶ S⁻¹ AND LIES TO THE NORTHEAST OF SYSTEM CENTRE. VERTICALLY IT IS EXTENDING UPTO 500 HPA LEVEL. LOW LEVEL CONVERGENCE IS SAME DURING PAST 24 HOURS AND IS AROUND 20 X10⁻⁵ S⁻¹ TO THE NRTHEAST OF SYSTEM CENTRE. UPPER LEVEL DIVERGENCE IS AROUND 30 X10⁻⁵ S⁻¹ TO THE NORTHEAST OF SYSTEM CENTRE. WIND SHEAR IS MODERATE TO HIGH (20-30 KNOTS) AROUND SYSTEM CENTRE AND IS INCREASE TOWARDS TAMILNADU COAST.

MOST OF THE NUMERICAL MODELS INCLUDING IMD GFS, ECMWF, GEFS, NCUM (G), NCUM (R) AND ECMWF ENSEMBLE ARE INDICATING SLIGHT INTENSIFICATION OF THE SYSTEM DURING NEXT 24 HOURS. HOWEVER, MODELS ARE UNANIMOUS W.R.T. MOVEMENT TOWARDS TAMILNADU COAST DURING NEXT 48 HOURS.

IN VIEW OF ALL THE ABOVE, IT IS INFERRED THAT THE DEPRESSION OVER SOUTHWEST BOB IS LIKELY TO INTENSIFY MARGINALLY DURING NEXT 24 HOURS INTO A DEEP DEPRESSION AND MOVE TOWARDS NORTH TAMILNADU COAST.

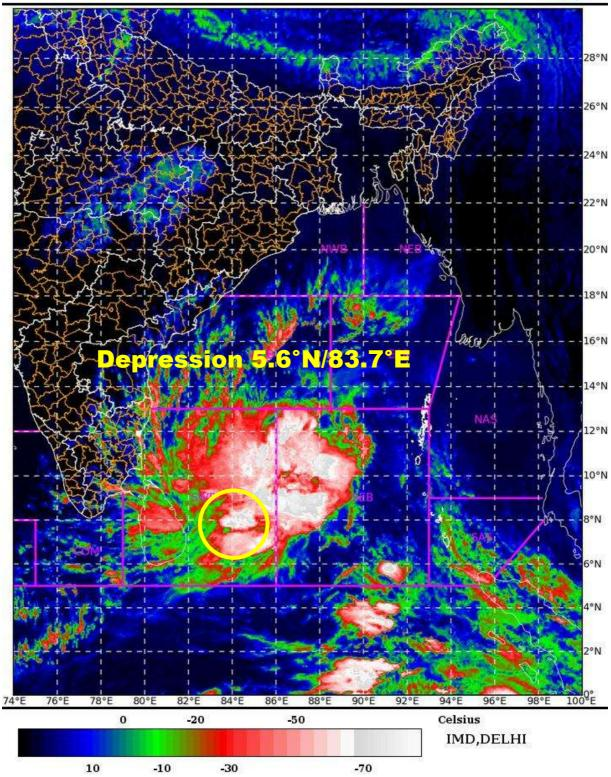
THE NEXT BULLETIN WILL BE ISSUED AT 0900 UTC OF 3 MARCH, 2022.

(DR RK JENAMANI) SCIENTIST-F RSMC NEW DELHI IMG_TIR1_TEMP 10.8 um

SAT: INSAT-3D IMG 03-03-2022/(0430 to 0457) GMT 03-03-2022/(1000 to 1027) IST

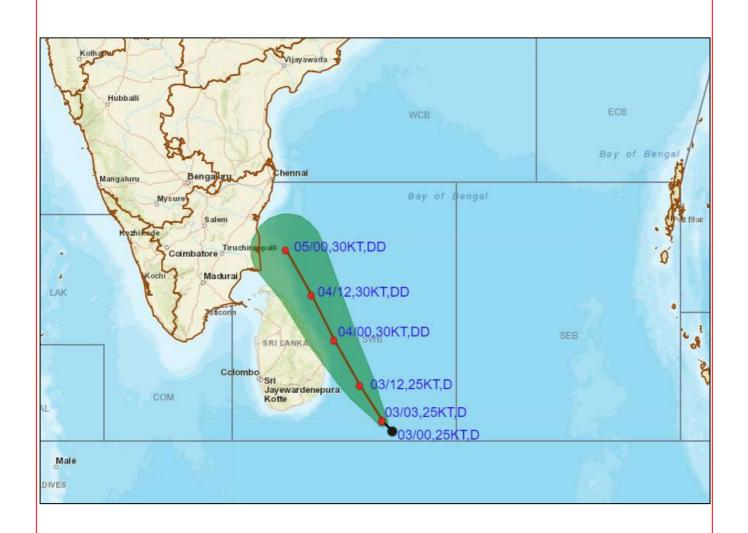


L1C Mercator





OBSERVED AND FORECAST TRACK ALONGWITH CONE OF UNCERTAINTY OF DEPRESSION OVER SOUTHWEST BAY OF BENGAL AND ADJOINING EQUATORIAL INDIAN OCEAN BASED ON 0300 UTC OF 3RD MARCH, 2022



DATE/TIME IN UTC IST=UTC + 0530

L: LOW PRESSURE AREA

WML: WELL MARKED LOW PRESSURE AREA

D: DEPRESSION (17-27 KT)


DD: DEEP DEPRESSION (28-33 KT) CS: CYCLONIC STORM (34-47 KT)

SCS: SEVERE CYCLONIC STORM (48-63KT)

VSCS: VERY SEVERE CYCLONIC STORM (64-89 KT)

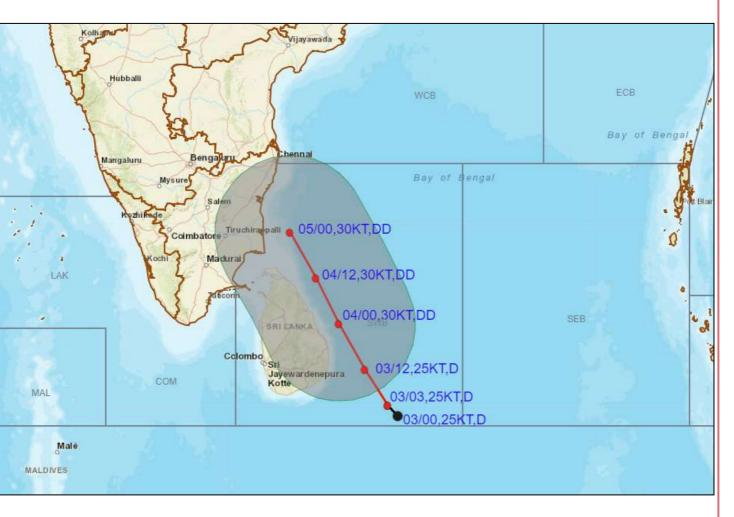
ESCS: EXTREMELY SEVERE CYCLONIC STORM (90-119 KT)

SuCS: SUPER CYCLONIC STORM (≥ 120 KT)





OBSERVED AND FORECAST TRACK ALONGWITH QUADRANT WIND DISTRIBUTION OF DEPRESSION OVER SOUTHWEST BAY OF BENGAL AND ADJOINING EQUATORIAL INDIAN OCEAN BASED ON 0300 UTC OF 3RD MARCH, 2022



ST=UTC + 0530

: LOW PRESSURE AREA

WML: WELL MARKED LOW PRESSURE AREA

: DEPRESSION (17-27 KT)

DD: DEEP DEPRESSION (28-33 KT)

CS: CYCLONIC STORM (34-47 KT) SCS: SEVERE CYCLONIC STORM (48-63KT)

SCS: VERY SEVERE CYCLONIC STORM (64-89 KT)

CCC. EVENE SEVERE CICEONIC STORM (04-05 RT)

SCS: EXTREMELY SEVERE CYCLONIC STORM (90-119 KT)

Sucs: SUPER CYCLONIC STORM @ 120 KT)

•	LESS THAN 34 KT
6	34-47 KT
6	≥ 48 KT
	OBSERVED TRACK
	FORECAST TRACK
	CONE OF UNCERTAINTY
AREA	OF MAXIMUM SUSTAINED WIND SPEED:
(1)	28-33 KT (52-61 KMPH)
	34-49 KT (62-91 KMPH)
	50-63 KT (92-117 KMPH)
	≥ 64 KT (≥118 KMPH)

IMPACT OVER THE SEA				
MSW (knot/kmph) Impact		Action		
28-33 (52-61)	Very rough seas	Total suspension of fishing operations		
34-49 (62-91)	High to very high seas	Total suspension of fishing operations		
50-63 (92-117)	Very high seas	Total suspension of fishing operations		
≥ 64 (≥118)	Phenomenal	Total suspension of fishing operations		